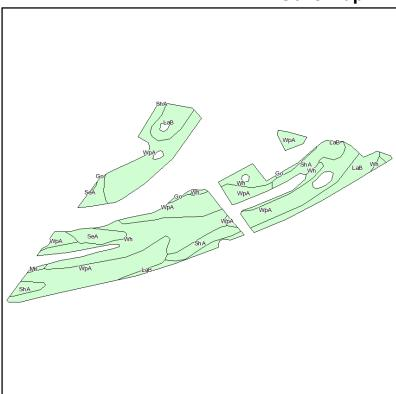

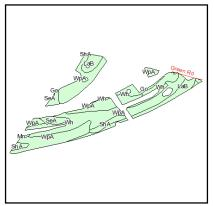
Soils Map







State: Kentucky
County: Henderson

Map Center: 37° 51' 16.23, 87° 42' 47.44

Township: Corydon
Acres: 99.9
Date: 9/3/2010





Weighted Average					142.9	5	9.4	50.3	56
Mn	Melvin silty clay loam	0.3	0.3%	IIIw	140	4.7	9.5	42	
Go	Ginat silty clay loam	0.8	0.8%	IIIw	88	4.4	7.9	49	
SeA	Sciotoville silt loam, 0 to 2 percent slopes (otwell flooded)	5	5.0%	llw	140	5	9.5	59	64
ShA	Sequatchie loam, 0 to 2 percent slopes	9	9.0%	ı	149	5.5	10	62	76
LaB	Lakin loamy fine sand, 2 to 6 percent slopes	12.3	12.3%	IIIs	88	3.6	6.3		52
Wh	Weinbach silt loam	23.2	23.2%	IIIw	123	4.7	8.4	52	
WpA	Wheeling silt loam, 0 to 2 percent slopes (elk flooded)	49.3	49.4%	I	166	5.5	10.5	59	80
Code	Soil Description	Acres	Percent of field	Non-Irr Class	Corn	Grass legume hay	Pasture	Soybeans	Winter wheat

1 of 1 9/3/10 2:22 PM