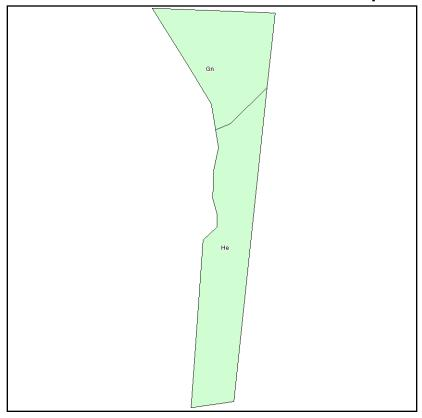

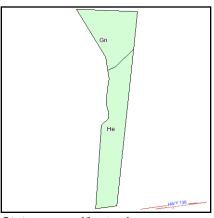
Soils Map







State: **Kentucky**County: **Henderson**

Map Center: 37° 48' 53.32, 87° 41' 9.41

Township: Corydon
Acres: 5.8
Date: 9/3/2010





Code	Soil Description	Acres	Percent of field	Non-Irr Class	Corn	Grass legume hay	Pasture	Soybeans	Winter wheat
Не	Henshaw silt loam	3.5	59.9%	llw	131	3.3	8.4	65	60
Gn	Ginat silt loam	2.3	40.1%	IIIw	96	4.7	8.4	52	
Weighted Average					117	3.9	8.4	59.8	35.9